# Towns of Jericho and Underhill

# Stormwater Mapping Project

February 2012





# VTDEC – CLEAN WATER INITIATIVE PROGRAM, WATERSHED MANAGEMENT DIVISION

https://dec.vermont.gov/water-investment/cwi/solutions/developed-lands/idde

Jim Pease, Jim.Pease@vermont.gov David Ainley, David.Ainley@vermont.gov

#### Overview

This stormwater infrastructure mapping project was completed for the municipality by the Agency of Natural Resources Ecosystems Restoration program to supplement the existing drainage data collected by the town and with the intention of providing a tool for planning, maintenance, and inspection of the stormwater infrastructure.

The GIS maps and geodatabase are meant to provide an overall picture and understanding of the connectivity or connectedness of the storm system on both public and private properties in order to raise the awareness of the need for regular maintenance. The generation and transport of nonpoint source pollution increases with increasing connectivity of a drainage system. Having an understanding of the connectedness of the system is also a valuable tool for hazardous material spill planning and prevention. Knowledge of the extent of the system is also essential for the detection and elimination of illicit discharges. Outfall locations and system connectedness data are used as a base for locating illicit or illegal discharges of non-stormwater to the municipal storm system and tracing them up to the source. Knowledge of which areas of the sewer service area have combined stormwater and sewer systems can better assist the municipality in planning and implementing combined sewer separation projects. Knowledge of the layout and extent of the stormwater system can inform options for cleaning up existing polluted stormwater discharges. This project provides information and guidance for potential retrofit treatment locations and opportunities. Finally, by providing a more thorough understanding of the system it is the hope that this project could be the basis for a local stormwater ordinance or be used to help enhance an existing stormwater management program.

## **Project Summary**

The principal goal of this project was to develop up to date municipal drainage maps. These drainage maps were created showing the paths that stormwater runoff travels from where it falls on impervious surfaces such as parking lots, roads, and rooftops, to the outfall points in various receiving waters. These maps show the stormwater infrastructure including features like pipes, manholes, catchbasins, and swales within a municipality. Data sources included data collected from field work, a mapping grade Trimble GPS unit, available state permit plans, record drawings, town plans, WWMD plans, existing GIS data from contractors, and the input and guidance of knowledgeable members from the municipalities.

A second goal of this project was to establish potential locations for Best Management Practice (BMP) stormwater retrofit sites. These are sites where stormwater treatment structures could be added and where they would be most cost effective and efficient for sediment and phosphorus or nitrogen removal. In order to develop a retrofit site list, drainage area subwatersheds were delineated around the drainage networks. Determining how the stormwater infrastructure was connected was necessary in determining the subwatershed drainage areas within the town.

Delineating the drainage areas was done using the stormwater infrastructure maps, along with satellite imagery, a Digital Elevation Model (DEM), and USGS topographic maps. These data sources were used to approximate where the land area within each municipality was draining to; as well as where the high points were that divided the sub-drainage areas. The completed maps show the drainage coverage for essentially the entire municipality, but with a focus on areas with greater concentrations of impervious cover.

Impervious cover layers were created by either hand digitization or by using a method of raster pixel calculation (with ArcGIS spatial analyst extension) to create a vegetation index from the National Agricultural Imagery Program (NAIP) 08 orthophotos. The area which contrasted with the vegetation represents impervious surfaces and was then modified with buffered water and roads layers to make it more accurate. A more detailed explanation of this process is available in a separate document. The impervious layer was used to calculate the percent of each delineated drainage area that would generate stormwater runoff. The percentage of impervious surface number for each subwatershed was then adjusted with a connectivity rating. A rating was assigned to each drainage area polygon describing how directly connected the impervious surfaces within that subwatershed are to the receiving water. By adjusting the percent impervious area numbers with this connectivity rating the effective impervious area (EIA) was established for each subwatershed (*Sutherland*, 1995). This effective impervious number is a more accurate description of the amount of runoff produced by each of the subwatersheds because it helps to take factors such as infiltration into account.

After the effective impervious numbers were calculated for the subwatersheds the Simple Method was used to estimate the annual sediment (TSS) and phosphorus (TP) or Nitrogen (TN) loads generated by each subwatershed. The Simple method uses information which includes the adjusted impervious value, average annual rainfall for the location, total subwatershed area, and a given pollutant concentration value to calculate an annual load for various pollutants (*Schueler*, 1987). Pollutant loads estimated by the Simple Method in this project are planning level estimates and are meant to give a general idea of the amounts of sediment or nutrient wash-off produced by each subwatershed for prioritization purposes. Subwatersheds were then prioritized, using the loading calculations as well as other criteria, and given Action List numbers ranging from 1 to 3 (one being the highest priority). The Action List number depends both upon loading values and feasibility of potential retrofit treatment options. Potential retrofit options listed in the TARGET maps are based on field observations and not on actual availability of land or willingness of landowner.

Water Quality Volume (WQv – the amount of storage needed to treat stormwater from a 0.9 inch storm) and Channel Protection Volume (CPv – the volume of storage that is needed to hold and slowly release stormwater for a 2.1inch rain event) were also calculated for delineated subwatershed areas. CPv calculations are only applicable if the receiving water is not a large body of water and is therefore susceptible to channel erosion. These numbers were used in the retrofit recommendation process because the volume of water to be treated was a key factor in determining the type of retrofit.

### **Project References**

Schueler, T. 1987. Technical Documentation of a Simple Method for Estimating Urban Storm Pollutant Export. Controlling Urban Runoff: A Practical Manual for Planning and Designing Urban BMPs. Appendix A.

Schueler, T. et.al., 2007. Urban Stormwater Retrofit Practices, Version 1.0. Manual 3, Center for Watershed Protection, August 2007.

Sutherland, R. 1995. Methodology for Estimating the Effective Impervious Area of Urban Watersheds. Technical Note 58 – Pervious Area Management. Watershed Protection Techniques. Vol. 2, No. 1

\*All data was created in an ArcGIS 10 Geodatabase format and is available from VTDEC.

# Subwatershed Data

Tables showing calculations and Priority drainage area retrofit possibilities

This is a key showing the abbreviations of the different stormwater treatment structures or practices listed in the calculation sheets.

	Abbreviation Key
Code	Structure Type
BB	Baffle Box
BFCB	Baffled Catchbasin
BR	Bioretention Area (aka Bioretention Filter)
BS	Buffer Strip (25' Min.)
СВ	Catch Basin
CBI	Catch Basin Insert
CD	Check Dam
DG	Detention Gallery
DI	Drop Inlet
DP	Dry Pond
DS	Dry Swale
DW	Drywell
	Extended Detention Pond with Micropool (aka
EDPMP	Micropool Extended Detention Basin)
GS	Grass Swale (aka Open Channel)
IB	Infiltration Basin
IG	Infiltration Gallery
IP	Infiltration Pipe
OF	Overland Flow
OGF	Organic Filter
POP	Pocket Pond
PP	Perforated Pipe
RDD	Roof Drain Disconnect
RR	Rock Riprap
RS	Riprap Swale
SB	Sediment Basin
SF	Sand Filter (aka Surface Sand Filter)
SS-SF	Swirl Separator – Sand Filter
ST	Septic Tank
SWPPP	Stormwater Pollution Prevention Plan
TT	Treatment Tank
WL	Wetland (Constructed)
WP	Wet Pond (Retention)
WS	Wet Swale

/atershed Number	Action List #	Proposed Action	Proposed or Existing Stormwater Treatment Practice	Permit Number	Watershed Area (Acres)	Percent Mapped Impervious Area (MIA)	Percent Effective Impervious Area	Sediment Load with Current Reductions (lbs)	Sediment Load with Priority Action (lbs)	Phosphorus Load with Current Reductions (lbs)	Phosphorus Load with Priority Action (lbs)	Water Quality Volume (Acre-Feet)	Channe Protectio
32	1	Bioretention-Rain Garden	BR/GS/OF		28.1	15	6	5,019	1,004	13.9	5.6	0.21	0.46
•	1	Bioretention-Rain	55/05		0.4	20	00	050	400	0.7		0.04	
2		Garden	BR/OF		2.1	38	23	958	192	2.7	1.1	0.04	
_	2	Combine with 17,	WP/URB/DSW/CB	C202 004F	40.0	1.4		400	00	0.0	4.0	0.00	
5		Wet Pond	/GS/OF	6392-9015	18.3	14	2	438	88	3.6	1.8	0.09	
47	2	Combine with 5,	WP/CB/IG/GS/CB/	FC07 004F		52	47	400	20	2.0	4.0	0.45	
17 54		Wet Pond	OF WELL CONTROL OF	5697-9015 4167-9015	4.4 56.6	53 17	47	182 382	36 382	2.0	1.0	0.15 0.32	4.07
54 69			WP/IB/GS/CB/GS/OF OF	4167-9015	157.5		3			4.2 39.0	4.2 39.0	0.32	1.07 0.12
57			OF OF		120.5	1	0 2	14,044 13,595	14,044 13,595	39.0	39.0	0.60	0.12
57 55			GS/OF	3328-9010		6 14						0.58	4.04
36			GS/OF GS/OF	3320-9010	86.9 67.3		3 6	12,378	12,378	34.4	34.4	0.53	1.31
75			OF			15	1	12,201 9,948	12,201 9,948	33.9 27.6	33.9 27.6	0.52	1.14
105			OF OF		90.1	6							0.7
105			OF OF		73.7	9	3	9,930	9,930	27.6	27.6	0.42	0.77
104			CB/GS/OF	FC07 004F	51.5		3	7,239	7,239	20.1 19.7	20.1	0.31	
			OF	5697-9015	20.4	30	16	7,087	7,087	-	19.7	0.30 0.29	0.00
13 88			CB/OF		38.8	15	6	6,847	6,847 6.684	19.0 18.6	19.0 18.6	0.29	0.62
78					43.0	12	4	6,684	- /				0.57
_			GS/OF		40.8	13	4	6,493	6,493	18.0	18.0	0.28	
12			OF CS/OF	3328-9010	59.0	4	·	5,923	5,923	16.5	16.5	0.25	-
22			GS/OF	3328-9010	29.7	20	7	5,747	5,747	16.0	16.0	0.24	0.40
20			OF		25.8	17	7	5,174	5,174	14.4	14.4	0.22	0.49
96			CB OF		15.2	29	16	5,113	5,113	14.2	14.2	0.22	0.49
102 106			CB/GS/OF		35.2	9 39	3 24	4,742 4,604	4,742 4,604	13.2 0.0	13.2 0.0	0.20 0.20	0.37
					9.8			,					0.00
51			GS/OF GS/OF		33.3	10	3	4,591	4,591	12.8	12.8	0.20	0.30
10			OF		17.7 35.3	20	9 2	4,057	4,057	11.3 11.2	11.3	0.17	0.39
29			GS/OF		37.8	7 3	1	4,043	4,043	10.3	11.2	0.17 0.16	0.14
18 53			GS/OF/Pooling Area		37.8	16	4	3,719 3,687	3,719 3,687	10.3	10.3 13.7	0.16	0.14
26			OF OF		26.5	10	3	3,645	3,645	10.1	10.1	0.26	0.6
26 58			OF OF		35.2	4	1	3,581	3,581	9.9	9.9	0.15	+
9			OF OF		17.7	16	7	3,396	3,396	9.9	9.9	0.15	0.3
9 87			OF OF		17.7	13	5	3,396	3,289	9.4	9.4	0.14	0.3
40			GS/OF		13.2	22	10	3,268	3,268	9.1	9.1	0.14	0.2
40			GS/OF GS/OF		16.0	17	7	3,268	3,268	8.8	8.8	0.14	0.3
67			GS/OF GS/OF		20.5	17	4	3,154	3,162	8.8	8.8	0.14	+
72		+	OF		15.6	17	7	3,154		8.6	8.6	0.13	0.2
3			CB/OF		5.9	42	27	3,099	3,099 3,043	8.5	8.5	0.13	0.2
3 89		<u> </u>	OF		21.5	10	3	2,915		8.5 8.1		0.13	0.2
30		+	OF OF		18.8	10	4	2,915	2,915 2,817	7.8	8.1 7.8	0.12	0.2

	0110.0		1		lon and resoc	mmendation	\ \ \ \ \ \ \ \ \ \ \ \ \ \ \ \ \ \ \				
Watershed Number	Action List #	Proposed or Existing Stormwater Treatment Practice	Estimated Basin Construction Cost	Estimated Other BMP Construction Cost	Cost of Sediment Removal Per Pound (based on annual sediment load)	Cost of Phosphorus Removal Per Pound (based on annual phosphorus load)	Assistance Program	Number of LID - Roof raingardens to treat WQv (Residential)	Raingarden Cost	Number of LID - Roof Raingardens to treat CPv (Residential)	Raingardo Cost
32	1	BR/GS/OF	49,047		\$12	\$5,864	ERP, Section 319, LCBP	107	\$49,047	228	\$105,08
2	1	BR/OF	9,359		\$12	\$5,864	ERP, Section 319, LCBP				
5	2	WP/URB/DSW/CB/G S/ OF	\$53,972		\$154	\$29,595	ERP, Section 319, LCBP				
	,		combined with								
17	2	WP/CB/IG/GS/CB/OF	5 above								
54		WP/IB/GS/CB/GS/OF						162	\$74,674	534	\$245,59
69		OF						298	\$137,252	60	\$27,70
57		OF						289	\$132,868		
55		GS/OF						263	\$120,974	654	\$300,62
36		GS/OF						259	\$119,244	558	\$256,80
75		OF						211	\$97,226		<del>+</del> ,
105		OF						211	\$97,049	385	\$176,99
104		OF						154	\$70,752	000	ψ170,0
1		CB/GS/OF						151	\$69,258		
13		OF						145	\$66,919	311	\$142,92
		CB/OF						143	\$65,323	287	
88								142	\$65,323	287	\$132,05
78		GS/OF						138	\$63,456		
12		OF CONTRACT						126	\$57,883		
22		GS/OF									
20		OF									
96		СВ						109	\$49,970	243	\$111,5
102		OF						101	\$46,345	184	\$84,46
106		CB/GS/OF						98	\$44,993		
51		GS/OF						98	\$44,873	182	\$83,56
10		GS/OF						86	\$39,649	194	\$89,07
29		OF						86	\$39,517		
18		GS/OF						79	\$36,347	71	\$32,81
53		GS/OF/Pooling Area						131	\$60,060	338	\$155,5
26		OF						77	\$35,619		. ,-
58		OF							, , , , , , , , ,		
9		OF						72	\$33,187	158	\$72,58
87		OF OF						70	\$32,148	146	\$67,08
40		GS/OF						69	\$31,939	157	\$72,09
4		GS/OF						- 50	+=:,000	1	Ţ. <b>_</b> ,50
67		GS/OF						67	\$30,824		
72		OF OF						66	\$30,286	145	\$66,69
3		CB/OF						30	Ψ00,200	170	ψου,υε
89		OF					1	62	\$28,492	114	\$52,25
30		OF OF						60	\$27,532	119	\$54,55

Jericho	/Unde	rhill - Subw	atershed Pri	oritizatio	n and R	ecomme	ndations (p2	<u>()</u>				1	
***			Proposed or Existing			Percent Mapped	D. (Fee d	Sediment Load with Current	Sediment Load with	Phosphorus Load with Current	Phosphorus Load with	Water Quality	Channel
Watershed	Action	D 14.0	Stormwater	Permit	Watershed	Impervious	Percent Effective	Reductions	Priority	Reductions	Priority	Volume	Protection
Number	List #	Proposed Action	Treatment Practice CB	Number	Area (Acres) 5.2	` ′	Impervious Area 27	(lbs) 2.674	Action (lbs) 2,674	(lbs) 7.4	Action (lbs)	(Acre-Feet)	(Acre-Fee
48			GS/OF			42		, -	,		7.4	0.11	0.00
80 94			CB/OF		17.5 14.7	10	<u>3</u> 5	2,482 2,367	2,482	6.9 6.6	6.9 6.6	0.11	0.20
83			GS/OF		9.6	13 21	10	2,367	2,367 2,321	6.4	6.4	0.10	0.21
													0.22
59 100			OF OF		12.8 21.0	15 3	<u>6</u> 1	2,262 2,031	2,262 2,031	6.3 5.6	6.3 5.6	0.10 0.09	0.07
31			GS/OF		17.9	6	1 1	1,948	1,948	5.4	5.4	0.09	0.07
97			OF		10.6	15	<u> </u>	1,946	1,946	5.4	5.4	0.08	0.11
56			OF OF		15.5	8	2	1,891	1,891	5.3	5.3	0.08	0.13
85			GS/OF		13.4	10	3	1,878	1,878	5.2	5.2	0.08	0.15
65			OF OF		10.4	15	6	1,868	1,868	5.2	5.2	0.08	0.13
39			GS/OF		12.0	11	4	1,751	1,751	4.9	4.9	0.07	0.15
98			CB		2.1	52	45	1,728	1,728	4.8	4.8	0.07	0.13
19			OF		18.7	1	0	1,662	1,662	4.6	4.6	0.07	0.01
6			OF		13.9	7	2	1,602	1,602	4.5	4.5	0.07	0.01
45			GS/OF		4.7	29	15	1,570	1,570	4.4	4.4	0.07	
24			GS		1.4	73	63	1,562	1,562	4.3	4.3	0.07	0.12
28			OF		16.9	2	0	1,544	1,544	4.3	4.3	0.07	
79			GS/OF		10.9	10	3	1,503	1,503	4.2	4.2	0.06	0.12
68			GS/OF		11.0	9	3	1,474	1,474	4.1	4.1	0.06	
84			OF		10.1	10	3	1,367	1,367	3.8	3.8	0.06	0.11
37			GS/OF		4.3	27	14	1,343	1,343	3.7	3.7	0.06	0.13
7			OF		3.9	29	16	1,323	1,323	3.7	3.7	0.06	0.13
76			СВ		1.4	57	51	1,258	1,258	3.5	3.5	0.05	
81			OF		7.6	13	5	1,249	1,249	3.5	3.5	0.05	0.11
44			СВ		3.2	33	19	1,240	1,240	3.4	3.4	0.05	
27			GS/OF		3.6	30	16	1,234	1,234	3.4	3.4	0.05	0.12
73			CB/OF	4043-9010	5.0	25	10	1,197	1,197	3.3	3.3	0.05	0.14
25			OF		6.1	16	6	1,173	1,173	3.3	3.3	0.05	
49			OF/DA		19.2	6	1	1,167	1,167	4.1	4.1	0.08	
103			OF		3.0	30	16	1,027	1,027	2.9	2.9	0.04	0.10
90			OF		11.3	0	0	994	994	2.8	2.8	0.04	0.00
62			CB/GS		2.6	32	18	991	991	2.8	2.8	0.04	
66			CB/OF		3.5	25	12	985	985	2.7	2.7	0.04	

laniah a	/1 las al s	whill Culevial	tanakaal D	 	an and Dage		- / O t \	1			<del>                                     </del>
Jericno	/Unae	erhill - Subwat	ersned P	rioritizat	ion and Reco	mmendation	s (p2 cont.)	T			
Watershed Number	Action List #	Proposed or Existing Stormwater Treatment Practice	Estimated Basin Construction Cost	Estimated Other BMP Construction Cost	Cost of Sediment Removal Per Pound (based on annual sediment load)	Cost of Phosphorus Removal Per Pound (based on annual phosphorus load)	Assistance Program	Number of LID - Roof raingardens to treat WQv (Residential)	Raingarden Cost	Number of LID - Roof Raingardens to treat CPv (Residential)	Raingard Cost
48		СВ						57	\$26,132		
80		GS/OF						53	\$24,256	100	\$46,20
94		CB/OF						50	\$23,135	104	\$47,64
83		GS/OF						49	\$22,680	111	\$51,13
59		OF						48	\$22,109		
100		OF						43	\$19,849	35	\$16,19
31		GS/OF						41	\$19,034	54	\$24,99
97		OF						41	\$19,032	90	\$41,17
56		OF						40	\$18,482	66	\$30,21
85		GS/OF						40	\$18,353	75	\$34,68
65		OF						40	\$18,258	-	T
39		GS/OF						37	\$17,115	73	\$33,35
98		СВ							, , -	61	\$27,86
19		OF						35	\$16,241	6	\$2,904
6		OF							, ,		
45		GS/OF									
24		GS									
28		OF									
79		GS/OF						32	\$14,686	59	\$27,31
68		GS/OF						31	\$14,404		
84		OF						29	\$13,365	53	\$24,50
37		GS/OF						29	\$13,130	64	\$29,50
7		OF						28	\$12,928	63	\$28,85
76		СВ									
81		OF						27	\$12,202	55	\$25,35
44		СВ						26	\$12,117		
27		GS/OF						26	\$12,056	58	\$26,85
73		CB/OF						25	\$11,700	69	\$31,60
25		OF									
49		OF/DA						41	\$19,012		
103		OF						22	\$10,038	49	\$22,34
90		OF						21	\$9,710	0	\$0
62		CB/GS						21	\$9,689		
66		CB/OF						21	\$9,625		

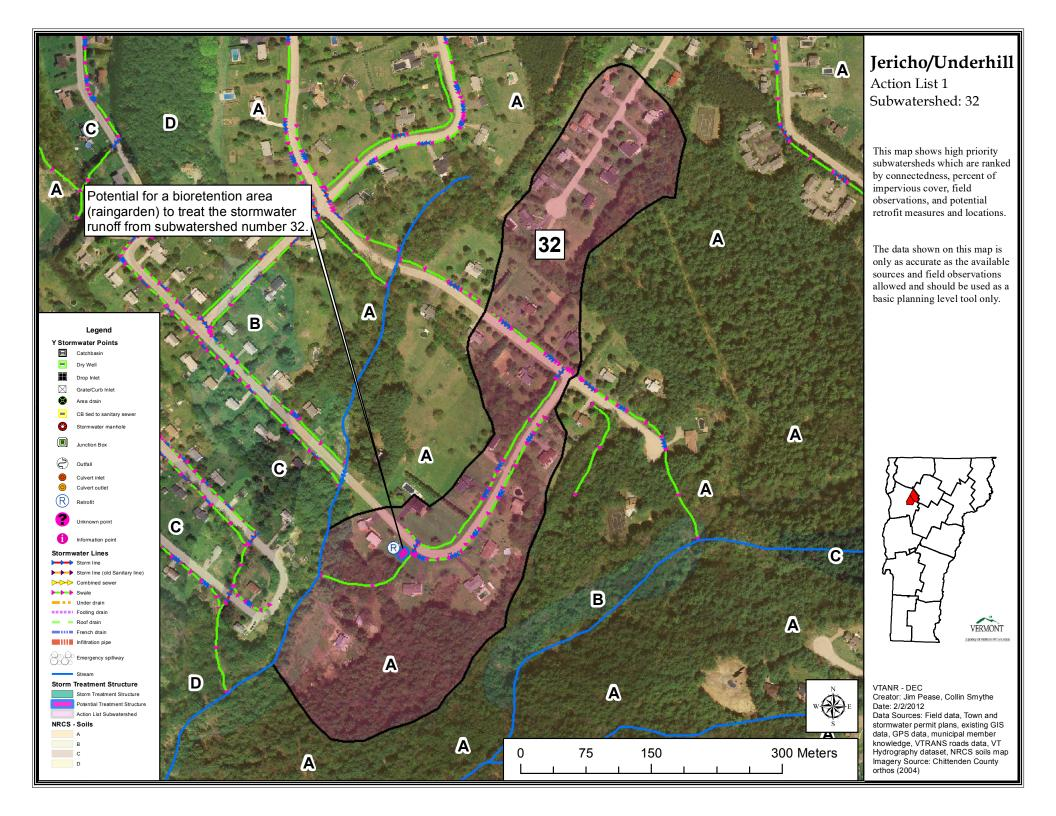
Watershed Number	Action	Proposed Action	Proposed or Existing Stormwater Treatment Practice	Permit Number	Watershed Area (Acres)	Percent Mapped Impervious Area (MIA)	Percent Effective Impervious Area	Sediment Load with Current Reductions (lbs)	Sediment Load with Priority Action (lbs)	Phosphorus Load with Current Reductions (lbs)	Phosphorus Load with Priority Action (lbs)	Water Quality Volume (Acre-Feet)	Chann Protecti (Acre-Fe
74			OF	4043-9010	8.4	9	2	973	973	2.7	2.7	0.04	0.09
95			CB/DW		2.1	48	33	963	963	2.8	2.8	0.05	0.1
63			СВ		2.7	22	16	941	941	2.6	2.6	0.04	
99			CB		1.0	56	50	915	915	2.5	2.5	0.04	0.0
21			СВ		0.8	74	70	904	904	2.5	2.5	0.04	0.00
71			DP(3)/WP/GS/OF	5585-9015	23.8	6	0	897	897	3.7	3.7	0.10	0.16
16			OF		6.6	10	3	896	896	2.5	2.5	0.04	
35			OF		8.3	5	1	864	864	2.4	2.4	0.04	0.04
23			CB/GS		0.7	81	73	861	861	2.4	2.4	0.04	0.00
101			CB/DP/GS		1.4	76	57	818	818	2.8	2.8	0.06	0.1
43			CB/GS		1.9	31	17	693	693	1.9	1.9	0.03	
8			OF		6.7	4	1	671	671	1.9	1.9	0.03	
14			GS/OF		4.1	13	4	656	656	1.8	1.8	0.03	
46			GS/WP/OF		5.6	25	12	641	641	2.7	2.7	0.07	
92			OF		7.2	0	0	638	638	1.8	1.8	0.03	0.0
64			CB		0.4	94	93	588	588	1.6	1.6	0.02	
33			OF		6.3	2	0	585	585	1.6	1.6	0.02	0.0
93			OF		4.7	7	2	562	562	1.6	1.6	0.02	0.0
60			OF		3.3	13	5	540	540	1.5	1.5	0.02	0.0
34			GS/OF		1.5	22	10	386	386	1.1	1.1	0.02	0.0
82			OF		1.8	18	7	379	379	1.1	1.1	0.02	0.0
47			CB		0.9	32	18	357	357	1.0	1.0	0.02	0.0
15			GS/OF		1.4	20	9	324	324	0.9	0.9	0.01	0.0
86			OF		3.6	0	0	322	322	0.9	0.9	0.01	0.0
61			CB/GS		1.0	28	14	312	312	0.9	0.9	0.01	0.0
91			GS/DSW	5718-9015	14.8	6	0	280	280	2.3	2.3	0.06	0.1
50			CB/OF		0.8	27	14	251	251	0.7	0.7	0.01	<u> </u>
11			CB/IG/OF		13.6	31	14	209	209	2.3	2.3	0.18	
77			CB		0.1	43	36	64	64	0.2	0.2	0.00	
52			CB/IB/DW(2)		10.8	10	2	64	64	0.7	0.7	0.05	0.1
70			DW		1.2	43	24	30	30	0.3	0.3	0.03	5
42			DW		0.2	89	83	16	16	0.2	0.2	0.01	
41			DW		0.7	35	17	13	13	0.1	0.1	0.01	
				Total acres	1,922.5		Totals (lbs)	272,438	267,161	762.5	749.7		

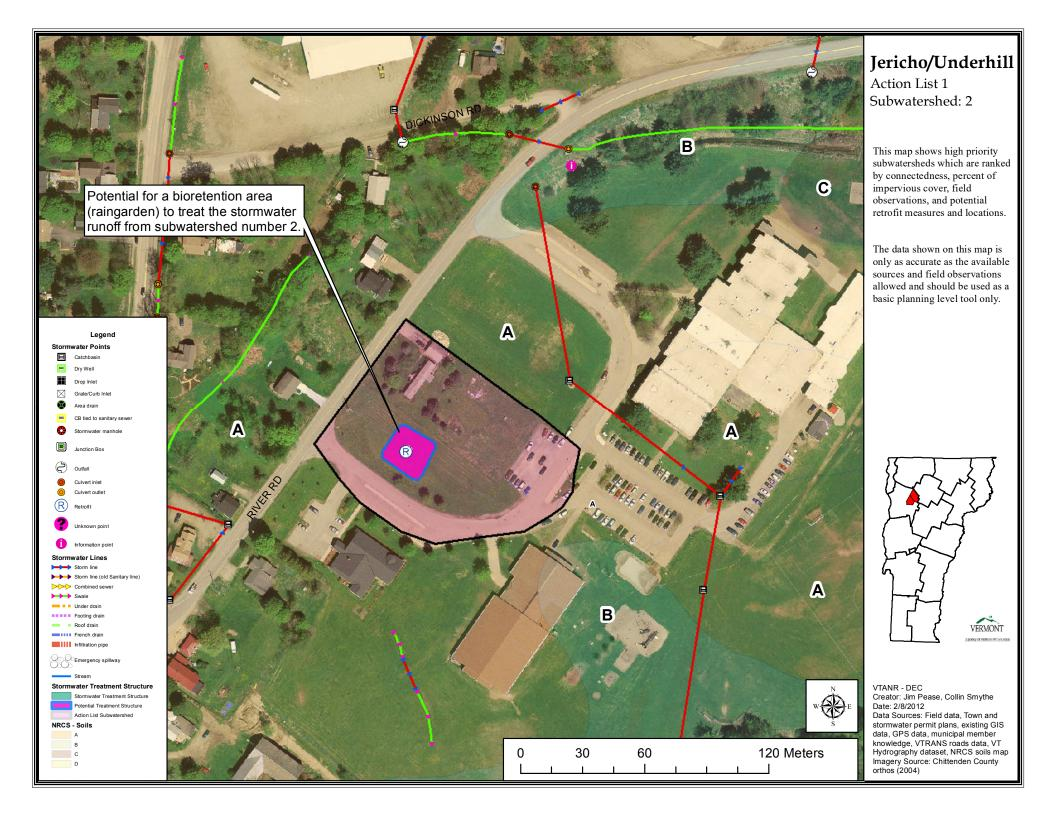
Jericho	/Unde	rhill - Subwat	tershed P	rioritizati	ion and Reco	mmendation	s (p3 cont.)				
			Estimated	Estimated	Cost of Sediment	Cost of Phosphorus		Number of LID - Roof		Number of LID - Roof	
		<b>Proposed</b> or Existing	Basin	Other BMP	Removal Per Pound	Removal Per Pound	Assistance Program	raingardens to		Raingardens to	
Watershed	Action	Stormwater	Construction	Construction	(based on annual	(based on annual		treat WQv	Raingarden	treat CPv	Raingard
Number	List #	Treatment Practice	Cost	Cost	sediment load)	phosphorus load)		(Residential)	Cost	(Residential)	Cost
74		OF						21	\$9,509	43	\$19,68
95		CB/DW						27	\$12,346	54	\$24,89
63		СВ									
99		СВ						19	\$8,938	32	\$14,66
21		СВ									
71		DP(3)/WP/GS/OF						48	\$21,921	80	\$36,58
16		OF									
35		OF						18	\$8,440	21	\$9,70
23		CB/GS							. ,		
101		CB/DP/GS									
43		CB/GS						15	\$6,775		
8		OF						14	\$6,562		
14		GS/OF							<b>\$5,552</b>		
46		GS/WP/OF						34	\$15,661		
92		OF OF						14	\$6,233	0	\$0
64		CB						1-7	ψ0,200	0	Ψ0
33		OF						12	\$5,715	7	\$3,44
93		OF						12	\$5,490	19	\$8,73
60		OF						11	\$5,282	13	ψ0,7 3
34		GS/OF						8	\$3,774	19	\$8,52
82		OF						0	\$3,774	19	\$0,52
								0	<b>#2.400</b>	47	Ф <del>7</del> СО
47 15		CB GS/OF						8	\$3,488	17	\$7,68
								_			-
86		OF OD/OD						7	\$3,146	0	\$0
61		CB/GS						7	\$3,049		000
91		GS/DSW						30	\$13,674	51	\$23,40
50		CB/OF						5	\$2,455		
11		CB/IG/OF						89	\$40,795		
77		СВ									
52		CB/IB/DW(2)						27	\$12,500	57	\$26,3
70		DW						13	\$5,810		
42		DW									
41		DW									

# Target Maps

# Showing Priority Action List Drainage Areas

And Potential Retrofit Locations





# Spill Control

and

# Vermont Hazardous Waste Management Regulations

# Have a spill control plan for accidental spills at municipal facilities and on municipal streets

These stormwater infrastructure maps show the connectivity of the stormwater system for the municipality as accurately as it could be determined with the collected and existing data. In the event of a spill this can be a valuable tool for controlling spills and in spill response.

Towns should be equipped with suitable equipment to contain and clean up spills of hazardous materials. Accidental spills of materials can be sources of runoff pollution if not addressed appropriately. If possible Towns should be prepared to address spills on municipal streets while at the same time contacting the state Waste Management Division. DPW managers should be aware of all applicable requirements and should contact regulatory authorities if requirements are not known.

All spills should be cleaned up immediately after they occur. For municipal facilities the creation of a site specific spill control and response plan in combination with spill response training for designated on-site personnel can be effective in dealing with accidental spills and preventing the contamination of soil, water, and runoff. Preparation of a spill containment, control, and countermeasures (SPCC) plan might be required to meet regulatory requirements (e.g., requirements regarding storage of specified chemicals above certain volume thresholds).

Even if a formal plan is not required, preparing one is a good idea. In general, an SPCC plan should include guidance to site personnel on the following:

- Proper notification when a spill occurs;
- Site responsibility with respect to addressing the cleanup of a spill;
- Stopping the source of a spill;
- Cleaning up a spill;
- Proper disposal of materials contaminated by the spill;
- Location of spill response equipment programs; and
- Training for designated on-site personnel.

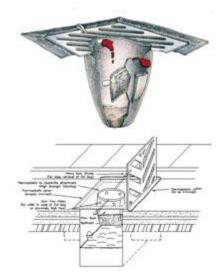
A periodic spill "fire drill" should be conducted to help prepare Town personnel in the event of a spill.

# Spill Prevention and Response Measures

#### **Catch Basin Inserts**

Catch Basin Inserts (Drain Guards / Sediment Traps) protect our rivers and streams by capturing sediment, debris, oil and grease at storm water catch basins. Catch Basin Inserts are an economical and effective method to protect you from costly clean-up work.

The standard filter material is a non-woven geotextile with built-in overflow ports for cases of abnormally high water flow or over-filled filter bags. Catch Basin Inserts are available with a replaceable 5" x 15" oil absorbent boom that floats to absorb any oil, gas or diesel entering a storm water catch basin.



#### **Urethane Drain Protector**

Urethane Drain Protectors are positive sealing drain covers that ensure spills do not enter drains. Drain Protectors are environmentally safe and resistant to chemicals, solvents and hydrocarbons. After use, the Drain Protector can be washed and stored in its tube storage container.



#### **Absorbent Socks**

Absorbent socks are flexible tubes used to contain and clean-up spilled fluids. Socks are widely used in industrial applications and are ideal for Spill Kits. Fast spreading spills are quickly stopped with a sock.



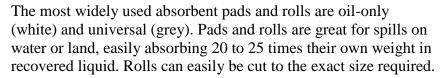
#### **Drums & Intermediate Bulk Containers (IBC's)**

New and reconditioned steel drums are ideal for storing solid and liquid waste. Poly drums available for durable outdoor storage or for building your own spill kits. Steel and poly drums are available in both tight-head (TH) and full open-head styles (FOH).



#### Pads & Rolls

Absorbent pads and rolls made from polypropylene fibers are the most popular form of absorbents on the market. Various types of absorbent pads and rolls can be used for different liquids and site applications.









#### Booms

#### **Linkable Absorbent Booms**

Absorbent booms are ideal for containing and cleaning up spills on water. Booms repel water and float even when completely saturated.

Absorbent booms are constructed with a strong mesh outer skin encasing non-linting and highly absorbent polypropylene filler. Linkable booms come complete with end rings and clips attached to nylon rope running the length of the boom.





#### **Collection basins**

Collection basins are permanent structures in which large spills or contaminated storm water is contained and stored before cleanup or treatment. Collection basins are designed to receive spills, leaks, etc., and to prevent pollutants from being released into the environment. Unlike containment dikes, collection basins can receive and contain materials from many locations across a facility.

#### **Containment diking**

Containment dikes are temporary or permanent earth or concrete berms or retaining walls that are designed to hold spills. Diking can be used at any industrial facility, but is most common for controlling large spills or releases from liquid storage and transfer areas. Diking can provide one of the best protective measures against the contamination of storm water because it surrounds the area of concern and keeps spilled materials separated from the storm water outside of the diked area.

### Curbing

Similar to containment diking, a curb is a barrier that surrounds an area of concern. Unlike diking, curbing is unable to contain large spills and is usually implemented on a small-scale basis. However, curbing is common at many facilities and in small areas where liquids are handled and transferred.

### **Granular Absorbents**

A variety of granular and powdered absorbents are available for the effective clean-up of spills on streets, construction sites and in repair shops. These products absorb spilled liquids of various kinds to greatly lower the viscosity, aiding in the clean-up of the spill.

## Sorbents, Gels, and Foams

Sorbents are compounds that immobilize materials by surface absorption or adsorption in the sorbent bulk. Gelling agents interact with the spilled chemical(s) by concentrating and congealing to form a rigid or viscous material more conducive to a mechanical cleanup. Foams are mixtures of air and aqueous solutions of proteins and surfactant-based foaming agents. The primary purpose of foams is to reduce the vapor concentration above the spill surface, thereby controlling the rate of evaporation.

#### § 7-105 EMERGENCY AND CORRECTIVE ACTIONS

### (a) Emergency actions

- (1) In the event of a discharge of hazardous waste or a release of a hazardous material, the person in control of such waste or material shall:
  - (A) Take all appropriate immediate actions to protect human health and the environment including, but not limited to, emergency containment measures and notification as described below; and
  - (B) Take any further clean up actions as may be required and approved by federal, state, or local officials, or corrective actions as specified under **subsection** (b) of this section so that the discharged waste or released material and related contaminated materials no longer present a hazard to human health or the environment.

## (2) Reporting

- (A) All discharges and/or releases that meet any of the following criteria shall be immediately reported to the Secretary by the person or persons exercising control over such waste by calling the Waste Management Division at (802) 241-3888, Monday through Friday, 7:45 a.m. to 4:30 p.m. or the Department of Public Safety, Emergency Management Division at (800) 641-5005, 24 hours/day:
  - (i) A discharge of hazardous waste, or release of hazardous material that exceeds 2 gallons;
  - (ii) A discharge of hazardous waste, or release of hazardous material that is less than or equal to 2 gallons and poses a potential or actual threat to human health or the environment; or
  - (iii) A discharge of hazardous waste, or release of hazardous material that equals or exceeds its corresponding reportable quantity under CERCLA as specified under 40 CFR § 302.4.

Note: Under the Federal Water Pollution Control Act, certain spills of "oil" and/or "hazardous substances" are prohibited and must be reported pursuant to the requirements of **40 CFR Part 110** / Discharge of Oil. Certain spills of hazardous substances must also be reported pursuant to CERCLA. In both cases, the National Response Center must be notified at **(800) 424-8802**. Finally, in addition to federal and state spill reporting, EPCRA requires that spills are also reported to local authorities.

- (B) A written report shall be submitted to the Secretary within ten (10) days following any discharge or release subject to **subsection** (a)(1) of this section. The report should be sent to: The Vermont Department of Environmental Conservation, Waste Management Division, 103 South Main Street, Waterbury, VT 05671-0404. The person responsible for submitting the written report may request that it not be submitted for small discharges and/or releases that were reported pursuant to subsection (a)(2)(A) of this section, and that have been entirely remediated within the ten (10) day period immediately following the discharge and/or release
- (3) If the discharge or release occurred during transportation, the transporter shall, in addition to notifying the Secretary:
  - (A) Notify the National Response Center at (800) 424-8802 or (202) 426-2675, if required by **49 CFR § 171.15**; and
  - (B) Report in writing to the Director, Office of Hazardous Materials Regulations, Materials Transportation Bureau, Department of Transportation, Washington, D.C. 20590, if required by **49 CFR § 171.16**; and
  - (C) A water (bulk shipment) transporter who has discharged hazardous wastes must give the same notice as required by **33 CFR § 153.203** for oil and hazardous substances.
- (4) If a discharge or release occurs and the Secretary determines that immediate removal of the waste is necessary to protect human health or the environment, the Secretary may authorize its removal by unpermitted transporters without the preparation of a manifest. Such hazardous waste may be transported to a site authorized by the Secretary under the provisions of § 7-503 to temporarily accept hazardous waste generated during an emergency cleanup of a discharge or release.
- (5) In the case of an explosives or munitions emergency response, if a Federal, State, Tribal or local official acting within the scope of his or her official responsibilities, or an explosives or munitions emergency response specialist, determines that immediate removal of the material or waste is necessary to protect human health or the environment, that official or specialist may authorize the removal of the material or waste by transporters who do not have EPA identification numbers or hold Vermont hazardous waste transportation permits and without the preparation of a manifest. In the case of emergencies involving military munitions, the responding military emergency response specialist's organizational unit must retain records for three years identifying the dates of the response, the responsible persons responding, the type and description of material addressed, and its disposition.

- (6) All clean up debris and residues that are hazardous waste must be transported ultimately to either:
  - (A) A designated facility;
  - (B) A person authorized by the Secretary to use such waste if the waste has been delisted pursuant to § 7-218;
  - (C) Some other location specified and authorized by the Secretary to receive clean up debris and residues if the waste has been delisted pursuant to § 7-218; or
  - (D) For hazardous waste not defined as hazardous in 40 CFR Part 261 (i.e., waste regulated as hazardous by Vermont), to a facility, that is not a designated facility, located in a state other than Vermont provided the facility can receive such waste under applicable state and local laws, regulations and ordinances.

## (b) Corrective actions

- (1) If a discharge of hazardous waste, or a release of hazardous material has not been adequately addressed under **subsection** (a)(1)(A) of this section the Secretary may require that the person or persons responsible pursuant to 10 V.S.A. § 6615 complete the following:
  - (A) Engage the services of an environmental consultant experienced in the investigation and remediation of hazardous waste-contaminated sites; and
  - (B) Within thirty (30) days from either the date of the discharge/release or the date that the release was discovered if the date of discharge/release is not known, or within a period of time established by an alternative schedule approved by the Secretary, submit for approval by the Secretary a work plan for an investigation of the contaminated site (i.e., site investigation) prepared by the environmental consultant. The site investigation shall define the nature, degree and extent of the contamination; and shall assess potential impacts to human health and the environment (refer to the document titled: "Site Investigation Procedure" which is available from the Secretary upon request); and
  - (C) Perform the site investigation within either ninety (90) days of receiving written approval of the work plan by the Secretary, or a period of time established by an alternative schedule approved by the Secretary. A report detailing the findings of the site investigation shall be sent to the Secretary for review; and

- (D) Within either thirty (30) days from the date of final acceptance of the site investigation report by the Secretary, or a period of time established by an alternative schedule approved by the Secretary, submit a corrective action plan prepared by the environmental consultant (refer to the document titled: "Corrective Action Guidance" which is available from the Secretary upon request); and
- (E) Implement the corrective action plan within either ninety (90) days of receiving written approval of the plan by the Secretary, or a period of time established by an alternative schedule approved by the Secretary. The corrective action activity shall continue until the contamination is remediated to levels approved by the Secretary; and
- (F) Submit to the Secretary all investigative, corrective action and monitoring reports, and all analytical results related to subsections (b)(1)(C) through (E) of this section, as they become available.
- (2) A used or fired military munition is a waste and is potentially subject to corrective action authorities pursuant to 10 V.S.A. § 6615, and the process described by subsection (b)(1) of this section if the munition lands off-range and is not promptly rendered safe or retrieved. Any imminent and substantial threats associated with any remaining material must be addressed. If remedial action is infeasible, the operator of the range must maintain a record of the event for as long as any threat remains. The record must include the type of munition and its location (to the extent the location is known).

#### § 7-106 LAND DISPOSAL RESTRICTIONS

(a) Certain hazardous wastes shall not be disposed of in or on the land. **40 CFR Part 268**, which is hereby incorporated by reference, except for 40 CFR §§ 268.5, 268.6, and 268.42(b), identifies those wastes which shall not be land disposed and describes the limited circumstances under which an otherwise prohibited waste may continue to be land disposed. The authority for implementing the CFR sections not incorporated by reference remains with the EPA.

**Note**: A copy of 40 CFR Part 268 (the Land Disposal Restrictions rule), as incorporated by these regulations, is available from the Secretary upon request.

- (b) In addition to the prohibitions of **40 CFR Part 268**, the Secretary may restrict the land disposal of any hazardous waste in the State of Vermont:
  - (1) Which may present an undue risk to human health or the environment, immediately or over a period of time; or
  - (2) Which would be incompatible with the **groundwater protection rule and strategy** of chapter 12 of the environmental protection rules.
- (c) Dilution of hazardous waste subject to the land disposal restrictions of 40 CFR Part 268 is prohibited pursuant to 40 CFR § 268.3.

#### § 7-107 ENFORCEMENT

- (a) Information that the generation, transportation, treatment, storage or disposal of hazardous waste may present an actual or potential threat to human health or the environment, or is a violation of the 10 V.S.A. chapter 159, or these regulations, or any term or condition of certification, order, or assurance, may serve as grounds for an enforcement action by the Secretary, including, but not limited to:
  - (1) After notice and opportunity for hearing, issuing an order directing any person to take such steps as are necessary to:
    - (A) Immediately cease and desist any operation or practice;
    - (B) Correct or prevent environmental damage likely to result from any deficiency in operation or practice;
    - (C) Suspend or revoke any certification and require temporary or permanent cessation of the operation of such facility;
  - (2) A request that the Attorney General or appropriate State's Attorney commence an action for injunctive relief, the imposition of penalties and fines provided in **10 V.S.A. § 6612** and other relief as may be appropriate.
  - (3) An order for reimbursement to any agency of federal, state, or local government from any person whose act caused governmental expenditures under 10 V.S.A § 1283.
  - (4) All other powers of enforcement available to the Secretary through **10 V.S.A.**, **chapter 201**.

- (b) The hearing by the Secretary identified under **subsection** (a)(1) of this section shall be conducted as a contested case. Pursuant to 10 V.S.A. § 6610(b), the Secretary may issue an emergency order without a prior hearing when an ongoing violation presents an immediate threat of substantial harm to the environment or an immediate threat to public health. An emergency order shall be effective upon actual notice to the person against whom the order is issued. Any person to whom an emergency order is issued shall be given the opportunity for a hearing within five (5) business days of the date the order is issued.
- (c) Inspections, investigations, and property access (10 V.S.A. § 8005)
  - (1) Inspections and investigations
    - (A) An investigator may perform routine inspections to determine compliance.
    - (B) An investigator may investigate upon receipt or discovery of information that an activity is being or has been conducted that may constitute or cause a violation.
    - (C) An investigator, upon presentation of credentials, may seek permission to inspect or investigate any portion of the property, fixtures, or other appurtenances belonging to or used by a person whose activity is required to be in compliance. The investigator shall state the purpose of the inspection or investigation. An inspection or investigation may include monitoring, sampling, testing, and copying of any records, reports, or other documents relating to the purposes to be served by compliance.
    - (D) If permission for an inspection or investigation is refused, the investigator may seek an access order from the district or superior court in whose jurisdiction the property is located enabling the investigator to perform the inspection or investigation.

#### (2) Access orders

- (A) If access has been refused, an access order may be sought pursuant to either 10 V.S.A. § 8005 or 10 V.S.A. § 6609.
- (B) Issuance of an access order shall not negate the Secretary's authority to initiate criminal proceedings in the same matter by referring the matter to the office of the attorney general or a state's attorney.

(d) In an action to enforce these regulations, anyone raising a claim that a certain material is not a hazardous waste, or is exempt from regulation as hazardous waste, must demonstrate that there is a known market or disposition for the material, and that they meet the terms of the exclusion or exemption. Appropriate documentation (such as contracts showing that a second person uses the material as an ingredient in a production process) to demonstrate that the material is not a waste, or is exempt from regulation, must be provided. Owners and operators of facilities claiming that they are actually recycling materials must show that they have the necessary equipment to do so.